Semiannual Progress Report Selection of Remedy – Lansing Generating Station

Lansing Generating Station Lansing, Iowa

Prepared for:



SCS ENGINEERS

25220082.00 | March 13, 2024

2830 Dairy Drive Madison, WI 53718-6751 608-224-2830

Table of Contents

Sect	ion	F	age				
1.0	Introduction and Purpose						
		Background					
	1.2	Site Information and Maps	1				
2.0 Summary of Work Completed							
	2.1	Monitoring Network Changes	2				
	2.2	Groundwater Monitoring	2				
	2.3	Statistical Evaluation	2				
	2.4	Landfill and Ash Pond Closure	3				
	2.5	Evaluation of Corrective Measure Alternatives	3				
3.0	Planı	ned Activities	5				

Tables

Table 1A.	Timeline for Completed Groundwater Sampling and Corrective Action Work – Selection of Remedy
Table 1B. Table 2.	Timeline for Closure Related Work – Selection of Remedy CCR Rule Groundwater Samples Summary

Figures

Figure 1.	Site Location Map

Figure 2. Site Plan and Monitoring Well Locations

I:\25220082.00\Deliverables\2024 Semiannual - Selection of Remedy\2024 March Semiannual SOR Report\240313_LAN_Semiannual Update - Remedy Selection_FINAL.docx

[This page left blank intentionally]

1.0 INTRODUCTION AND PURPOSE

The Semiannual Progress Report for remedy selection at the Interstate Power and Light Company (IPL) Lansing Generating Station (LAN) was prepared to comply with U.S. Environmental Protection Agency (U.S. EPA) regulations regarding the Disposal of Coal Combustion Residuals (CCR) from Electric Utilities [40 CFR 257.50-107], or the "CCR Rule" (Rule). Specifically, the selection of remedy process was initiated to fulfill the requirements of 40 CFR 257.97.

1.1 BACKGROUND

The Assessment of Corrective Measures (ACM) for the LAN Landfill and LAN Upper Ash Pond was completed on September 12, 2019. The ACM was completed in response to the detection of arsenic at a statistically significant level (SSL) above the Groundwater Protection Standard (GPS) in groundwater samples from downgradient monitoring well MW-302. ACM Addendum No. 1 was completed on November 25, 2020. ACM Addendum No. 2 was completed on June 5, 2023.

This Semiannual Progress Report summarizes data collected and remedy evaluation progress made since the September 2019 ACM and subsequent addendums, and outlines planned future activities. This semiannual progress report covers the 6-month period of September 2023 through February 2024.

IPL has continued to evaluate the source of the arsenic GPS exceedance since the November 2020 ACM Addendum No. 1 was issued. A second ACM addendum was completed in June 2023 to update the No Additional Action alternative based on the finding that the CCR units are not the source of the GPS exceedances. A selection of remedy report is being prepared as a culmination of the ACM process.

1.2 SITE INFORMATION AND MAPS

LAN is located along the west bank of the Mississippi River, south of the City of Lansing, in Allamakee County, Iowa. The address of the generating station is 2320 Power Plant Drive in Lansing, Iowa (**Figure 1**). The coal-fired generating plant at LAN ceased coal-fired electric generating activities at the end of 2022 and is currently being decommissioned. The facility also includes a CCR landfill (LAN Landfill) and a CCR settling pond (LAN Upper Ash Pond), which are currently being closed.

The two CCR units at the facility (LAN Landfill and LAN Upper Ash Pond) are monitored with a multi-unit groundwater monitoring system and are the subject of this Semiannual Progress Report. A map showing the CCR units and all background (or upgradient) and downgradient monitoring wells with identification numbers for the CCR groundwater monitoring program is provided as **Figure 2**.

Groundwater flow at the site is generally to the north-northwest, and the groundwater flow direction and water levels fluctuate seasonally due to the proximity to the river. Depth to groundwater as measured in the site monitoring wells historically varies from 1 to 107 feet below ground surface due to topographic variations across the facility and seasonal variations in water levels.

2.0 SUMMARY OF WORK COMPLETED

Work completed to support remedy selection for the LAN Landfill and LAN Upper Ash Pond is summarized in **Table 1A**. Work completed on the landfill and impoundment closures is summarized

in **Table 1B**. Activities completed within the 6-month period covered by this Semiannual Progress Report are discussed in more detail below.

2.1 MONITORING NETWORK CHANGES

There were no changes to the LAN monitoring well network between September 2023 and February 2024. The monitoring well locations are shown on **Figure 2**.

2.2 GROUNDWATER MONITORING

Since confirmation of the arsenic exceedance in MW-302, multiple groundwater samples have been collected from the site to understand the nature and extent of any arsenic release. Prior to this reporting period, IPL continued with assessment monitoring and also collected samples from eight delineation wells on site for groundwater quality parameters (dissolved arsenic, total and dissolved iron, magnesium, total and dissolved manganese, dissolved molybdenum, potassium, sodium, total, carbonate, and bicarbonate alkalinity). This and supporting data indicate that a source other than the CCR units is causing the exceedance, such as a change in the geochemistry immediately at or around monitoring well MW-302 due to the presence of organic carbon in the soil. Samples have also been collected from an additional monitoring well installed at the downgradient waste boundary, an underground intercept drain along the waste boundary, and nearby surface waters; additional samples indicate the CCR units are not the source of the arsenic concentrations above the GPS in groundwater samples from MW-302. Additional information is presented in **Section 2.5**.

Since the September 2023 semiannual update, groundwater samples were collected during one event in October 2023. The one event included the following:

- The October monitoring event was part of the routine semiannual assessment monitoring program.
- The wells sampled and water levels measured included the wells in the original monitoring program (MW-6, MW-301, MW-302, and MW-303) and eight additional wells (MW-302A, MW-304, MW-304A, MW-305, MW-306, MW-306A, MW-307, and MW-307A). MW-308 and MW-309 were measured for water levels only. Note that MW-303 was dry on October 30th sampling day and a water level was the only measurement made in the well during the event on October 31st.

A full round of monitoring well and staff gauge measurements was also performed in October 2023. Both CCR Rule monitoring wells and state monitoring program wells were included.

A summary of groundwater samples collected since submittal of the ACM is provided in Table 2.

2.3 STATISTICAL EVALUATION

Statistical evaluation of sampling results during the period covered by this update will be discussed in the 2024 Annual Groundwater Monitoring and Corrective Action Report, due on January 31, 2025.

One exceedance for arsenic occurred above the GPS and was determined to be an SSL for the October 2023 sampling event. Based on continued assessment of the nature and extent of arsenic, current data indicates that the source of the arsenic GPS exceedances is unrelated to the Upper Ash Pond and Landfill CCR units.

2.4 LANDFILL AND ASH POND CLOSURE

IPL closed the LAN Landfill in 2023 by placing a final cover over the remaining active area in accordance with the written Closure Plan issued in September 2016. Additionally, IPL completed closure construction at the LAN Upper Ash Pond in 2023. Closure construction at the LAN Upper Ash Pond included CCR removal, consolidation of dredged and excavated CCR within the CCR surface impoundment limits, and in-place closure with a cap. Closure by removal of CCR was completed in the North Pond Closure Area (northern portion of the LAN Upper Ash Pond) with removed CCR consolidated to the South Pond Closure Area (southern portion of the LAN Upper Ash Pond). In-place CCR and consolidated CCR, coal, and coal-impacted soil from decommissioning activities at LAN were placed in the South Pond Closure Area. The South Pond Closure Area was capped with a low-permeability soil cover as described in the November 13, 2020, Closure Plan for Existing CCR Surface Impoundment – Amendment No. 2. Key closure activities completed during the reporting period include:

- Abandoning Upper Ash pond closure geotechnical monitoring instrumentation (inclinometers and vibrating wire piezometers.
- Restoration of the LAN Landfill, LAN Upper Ash Pond closure area, and former coal yard construction areas.
- Modifications of the former coal yard storm water outlet structure.
- Federal certification of the LAN Landfill closure in accordance with the written closure plan and the requirements of 40 CFR 257.102.
- Submittal of a closure construction documentation report to Iowa Department of Natural Resources (IDNR) for the LAN Landfill in accordance with the written closure plan and Permit No. 03-SPD-05-01P.
- Submittal of a closure construction documentation report to IDNR for the LAN Upper Ash Pond in accordance with the written closure plan and Permit No. 03-SPD-13-23.
- Received closure permit No. 05-SDP-05-01C for the LAN Landfill from IDNR.
- Continued weekly CCR inspections of the LAN Upper Ash Pond.
- Conducted monthly closure inspections of the LAN Landfill from November 2023 through March 2024.

A summary of the CCR unit closure activities completed during the current reporting period is provided in **Table 1B**.

2.5 EVALUATION OF CORRECTIVE MEASURE ALTERNATIVES

A qualitative assessment of potential Corrective Measure Alternatives using the selection criteria in 40 CFR 257.97(b) and (c) was provided in the September 2019 ACM and revised in the November 2020 ACM Addendum No. 1.

The ACM Report and ACM Addendum No. 1 were originally prepared based on the potential relationship of the arsenic impacts to the disposal of CCR. Based on continued assessment of the

nature and extent of arsenic, the source of the arsenic is unrelated to the LAN Landfill and LAN Upper Ash Pond. This additional assessment is summarized in the ACM Addendum No. 2, which was completed in June 2023 and was discussed at the public meeting in July 2023.

Several activities have been completed since the initial arsenic GPS exceedances to enhance IPL's understanding of arsenic concentrations downgradient of the CCR units:

- Installation and sampling of the monitoring well nest MW-307 and MW-307A directly between the arsenic-impacted well MW-302 and the CCR units.
- Installation of water level wells MW-308 and MW-309 to the north of well MW-302.
- Four rounds of groundwater sampling at monitoring wells MW-307/MW-307A.
- Re-evaluation of horizontal and vertical groundwater flow conditions after the installation of the new MW-307/MW-307A wells and water level wells MW-308 and MW-309.
- Two rounds of surface water sampling results from the surface water outfall adjacent to impacted monitoring well MW-302.
- A review of the CCR well boring logs to identify variations in soil and the presence of natural sources of organic carbon.
- Water sample analysis from the LAN Upper Ash Pond.
- Evaluation of the interceptor drain located between the LAN Upper Ash Pond and well MW-302.
- Evaluation of the construction and closure history of the Lower Ash Pond located between the CCR units and well MW-302.
- A geochemical assessment of arsenic in groundwater by ReSolution Partners LLC.

The site conceptual model has been revised to incorporate information from the activities listed above and are included in the ACM Addendum No. 2.

Arsenic occurs naturally in the environment but is also commonly present in CCRs. Based on continued assessment of the nature and extent of arsenic, current data indicates that the source of the arsenic GPS exceedances is unrelated to the LAN CCR units. Supporting evidence includes 1) consistently low arsenic concentrations in laboratory tests of groundwater samples from the monitoring well nest installed between the CCR Units and the well where arsenic concentrations exceed the GPS, and 2) arsenic concentrations below the GPS from a sample of the groundwater interceptor drain installed between the Upper Ash Pond and the well where arsenic concentrations exceeded the GPS.

One line of evidence supporting an alternate source of arsenic GPS exceedances observed anoxic reducing conditions that can result in increased arsenic concentrations in a localized area near the well with arsenic GPS exceedances. Anoxic conditions may be caused by the organic material described in the boring log of the well with arsenic GPS exceedances, which was absent in other site monitoring wells.

3.0 PLANNED ACTIVITIES

Planned activities within the next reporting period include the following:

- Continue semiannual assessment monitoring for the existing monitoring well network and new monitoring wells.
- Update the groundwater monitoring network certification to include MW-307 and remove MW-302 due to the impact of arsenic caused by a non-CCR source.
- Continue semiannual SOR progress reporting as needed.
- Continue evaluation of groundwater flow and groundwater quality.
- Update conceptual site model based on findings of the ongoing groundwater sampling.
- Complete the Selection of Remedy report.

No further closure earthwork activities are planned for the LAN Landfill and the LAN Upper Ash Pond. Final pending activities include certifying the closure of the LAN Upper Ash Pond in accordance with 40 CFR 257.102 and preparing and posting the deed notification for the Upper Ash Pond in accordance with 40 CFR 257.102(i).

[This page left blank intentionally]

Tables

- 1A Timeline for Completed Groundwater Sampling and Corrective Action Work – Selection of Remedy
- 1B Timeline for Closure Related Work Selection of Remedy
- 2 CCR Rule Groundwater Samples Summary

Table 1A. Timeline for Completed Groundwater Sampling and Corrective Action Work Selection of Remedy Lansing Generating Station / SCS Engineers Project #25220082.00

Date	Activity							
Activities Completed During Previous Semiannual Reporting Periods								
May 2019	Installed additional monitoring wells to investigate nature and extent (MW-304, MW-305, and MW-306).							
June 2019	Sampled new monitoring wells (MW-304, MW-305, and MW-306).							
September 2019	Completed ACM.							
September 2019	Completed the Well Documentation Report for new wells.							
October/November 2019	Planned field investigation for extent and quantity of source areas and geotechnical properties for remedy evaluation.							
October to December 2019	Planning, permitting, and access arrangements for three additional monitoring wells (piezometers) to investigate the vertical extent of impacts.							
December 2019	Installed additional monitoring wells (piezometers) to investigate vertical groundwater flow and groundwater quality.							
December 2019	Sampled assessment well MW-306.							
January 2020	Completed Statistical Evaluation of October 2019 groundwater monitoring results.							
January 2020	Completed 2019 Annual Groundwater Monitoring and Corrective Action Report.							
February 2020	Sampled assessment well MW-306.							
March 2020	Completed Semiannual Progress Report for the Selection of Remedy.							
July 2020	Sampled new piezometers 302A, 304A, and 306A.							
August 2020	Initiated planning for the public ACM meeting.							
August 2020	Completed annual landfill Inspection.							
September 2020	Completed Semiannual Progress Report for the Selection of Remedy.							
October 2020	Held public ACM meeting.							
November 2020	Submitted application to EPA for a site-specific alternative deadline to initiate closure of the Upper Ash Pond.							
November 2020	Completed ACM Addendum No. 1.							
December 2020	Completed additional LAN Upper Ash Pond CCR sampling for bench scale testing.							

Table 1A. Timeline for Completed Groundwater Sampling and Corrective Action Work Selection of Remedy Lansing Generating Station / SCS Engineers Project #25220082.00

Date	Activity							
Activities Completed During Previous Semiannual Reporting Periods								
January 2021	Completed 2020 Annual Groundwater Monitoring and Corrective Action Report.							
February 2021	Sampled MW-304A and MW-306 for selected parameters.							
March 2021	Completed Semiannual Progress Report for the Selection of Remedy.							
June 2021	Sampled both plant water supply wells for molybdenum.							
June 2021	Installed three additional monitoring wells and a piezometer to provide additional information on vertical and horizontal groundwater flow, as well as target groundwater quality parameters.							
July 2021	Sampled MW-304A, MW-306, MW-307, and MW-307A for selected parameters.							
August 2021	Performed research on regional molybdenum concentrations in bedrock.							
August 2021	Completed Well Documentation Report for monitoring wells MW-307, MW-307A, MW-308, and MW-309.							
August 2021	Completed additional sampling event at MW-307 and MW-307A.							
September 2021	Completed Semiannual Progress Report for the Selection of Remedy.							
October 2021	Completed semiannual assessment monitoring event, including additional groundwater quality parameters.							
January 2022	Completed Statistical Evaluation of October 2021 groundwater monitoring results.							
January 2022	Completed 2021 Annual Groundwater and Monitoring and Corrective Action Report.							
October 2021 - February 2022	Updated arsenic in groundwater evaluation and site conceptual model.							
February 2022	Measured water levels in all site monitoring wells.							
February 2022	Collected additional sample from combined outfall 001 and surface water near well MW-302.							
March 2022	Completed Semiannual Progress Report for Selection of Remedy.							
April 2022	Conducted semiannual assessment monitoring event.							
Complete Abandonment of MW-20, a non-CCR network well used to assess groundwater elevatic May 2022 groundwater quality between the LAN Landfill and LAN Upper Ash Pond. The well was abandone for closure activities.								
June 2022	Completed Statistical Evaluation of February 2022 groundwater monitoring results.							
September 2022	Completed Semiannual Progress Report for the Selection of Remedy.							
September 2022	Met with EPA to discuss format of an ASD/ACM Addendum, or SOR that permits moving forward with no planning corrective actions for an arsenic SSL.							

Table 1A. Timeline for Completed Groundwater Sampling and Corrective Action Work Selection of Remedy Lansing Generating Station / SCS Engineers Project #25220082.00

Date	Activity						
	Activities Completed During Previous Semiannual Reporting Periods						
October 2022	Completed semiannual assessment monitoring event, including additional groundwater quality parameters.						
December 2022 Received feedback from EPA on the process for documenting nature and extent analysis within a addendum and the SOR report.							
December 2022 - February 2023	Prepared draft ACM Addendum No. 2 that provides evidence of no SSLs related to the CCR Units.						
January 2023	Completed Statistical Evaluation of October 2022 groundwater monitoring results.						
January 2023	Completed 2022 Annual Groundwater and Monitoring and Corrective Action Report.						
February 2023	Completed the October 2022 Groundwater Results Report.						
March 2023	Completed of Semiannual Progress Report - Selection of Remedy.						
April 2023 Conducted Semiannual groundwater monitoring event.							
June 2023	ACM Addendum No. 2 Report completed.						
July 2023	Public meeting held July 17, 2023.						
July - August 2023	Dewatering well abandonments.						
August 2023	Completion of April 2023 Sampling Results report.						
	Activities Completed During the Current Semiannual Reporting Period						
September 2023	Prepared a semiannual SOR progress report for the March through August 2023 period.						
October 2023	Completed a semiannual groundwater sampling event.						
September 2023 - February 2024	Evaluated post Upper Ash Pond closure groundwater elevations.						
January - February 2024	Continued preparation of the Selection of Remedy Report.						
January 2024	Completed the 2023 Annual Report.						
February 2024	Completed an October 2023 Results Letter report.						

 Created by:
 NDK
 Date: 2/19/2020

 Last revision by:
 NLB
 Date: 2/5/2024

 Checked by:
 TK
 Date: 2/22/2024

I:\25220082.00\Deliverables\2024 Semiannual - Selection of Remedy\2024 March Semiannual SOR Report\Tables\[Table 1A_Timeline for Groundwater

Date	Activity						
	Activities Completed During Previous Semiannual Reporting Periods						
May 2020	Completed hydrographic survey of the LAN Upper Ash Pond and LAN Landfill topographic survey.						
June 2020	Completed field phase of a geotechnical study of the CCR surface impoundment.						
January 2021	Completed benchtop dredge test and laboratory testing of residual CCR.						
March 2021	Issued a Request for Proposal (RFP) to landfill and pond closure contractors to conduct pre-construction services.						
July 2021	Selected a contractor to provide preconstruction services for ash pond and landfill closures.						
August 2021	Conducted design reviews and site visits with pond and landfill closure preconstruction services contractor and evaluated permitting needs for preconstruction field testing. Initiated field testing.						
August 2021	Performed test pits in and around the LAN Landfill and LAN Upper Ash Pond to evaluate site conditions and CCR behavior during excavation, moisture conditioning, and placement.						
August - September 2021	Performed test fills on the CCR in the LAN Upper Ash Pond. Installed geotechnical monitoring instruments including settlement plates and vibrating wire piezometers in the test fills and underlying CCR.						
October 2021	Installed four groundwater dewatering pilot test wells along the west side of the LAN Upper Ash Pond and completed a pump test to evaluate the design of a groundwater dewatering system for the closure of the LAN Upper Ash Pond.						
October 2021	Pilot-tested in-situ stabilization of CCR using portland cement grout within the LAN Upper Ash Pond.						
October - November 2021	Pilot-tested CCR dredging and geotextile tube dewatering of dredged materials at the LAN Upper Ash Pond.						
November 2021 - February 2022	Incorporated preconstruction testing into LAN Upper Ash Pond closure design (ongoing effort).						
January - February 2022	Developed Upper Ash Pond closure permit applications (ongoing effort).						
February 2022	Completed evaluation of potential off-site general fill material for use in LAN Upper Ash Pond closure.						
February 2022	Evaluated groundwater dewatering pump test discharge data (ongoing effort).						
March 2022	Repaired the Upper Ash Pond West Berm Piezometer.						
March 2022	The remaining bridge lift platform construction across the LAN Upper Ash Pond was completed.						
May 2022	Ash pond closure contractor was mobilized.						
May 2022	Preparation gravel placement and grading of contractor laydown area in the Closed Lower Pond area.						
May - June 2022	The closure contractor dewatered the southern end of the Upper Ash Pond.						
June - July 2022	Scour protection grading preparation and installation began in the LAN Upper Ash Pond - South Pond Closure Area. Drainage trenches developed and the placement of the 40-mil geomembrane.						

Date	Activity							
June - July 2022	Hauled, placed, and conditioned some CCR from the LAN Upper Ash Pond up to the LAN Landfill.							
June - August 2022	Installed the In-Situ Stabilization (ISS) wall. Installed ISS wall through middle of bridge lift platform.							
May - August 2022	Installed two dewatering wells and pumping begins at the west end of the LAN Upper Ash Pond for ISS Wall work.							
May - August 2022	The closure contractor installed submersible pumps in two previously installed dewatering wells and began pumping at the west end of the LAN Upper Ash Pond to supply water for In-Situ Stabilization (ISS) wall construction.							
August 2022	North Pond water level allowed to rise for dredging. Prior to late July, the water level was drawn down for ISS work.							
August 2022	Dredged the Upper Ash Pond North Pond closure area and filling geotextile dewatering tubes in the prepared scour protection layer area in the South Pond Closure Area.							
September 2022 - October 2022	Dredged the Upper Ash Pond North Pond closure area and filled geotextile dewatering tubes in the prepared scour protection layer area in the South Pond Closure Area. Hauled coal and soil impacted with coal from the Coal Yard to the South Pond Closure Area.							
September 2022	Submitted a Temporary and Limited (T&L) Antidegradation request to the IDNR for the addition of the polymers/coagulant used in the dredging and geotube dewatering process on September 14, 2022. The IDNR issued the T&L Antidegradation approval on September 16, 2022.							
November 2022	Excavated CCR from the Upper Ash Pond North Pond closure area and placed it in the South Pond Closure Area. Hauled coal and soil impacted with coal from the Coal Yard to the South Pond Closure Area.							
November 2022	Completed and submitted an application to the Allamakee County Board of Health for drilling remaining temporary groundwater dewatering wells at the Upper Ash Pond. Permit coverage was granted on November 30, 2022.							
November 2022	Submitted the state sanitary disposal project closure permit applications for the LAN Landfill and LAN Upper Ash Pond.							
November 2022	Issued the annual progress report required by 40 CFR 257.103(f)(2)(x), Annual Progress Report – Site-Specific Alternative Deadline to Initiate Closure of CCR Surface Impoundments.							
December 2022	All sluicing of CCR to the pond has permanently ended. The only remaining discharges to the LAN Upper Ash Pond are limited to freeze protection and runoff that includes landfill contact water.							
December 2022	Received an updated state sanitary disposal project permit for the LAN Landfill incorporating the closure plan.							
December 2022	Submitted a Joint Permit Application for Upper Ash Pond closure and decommissioning activities that may impact navigable waterways and the floodplain in the vicinity of the LAN facility.							
December 2022	Coal-fired electrical generating activities ceased as of December 31, 2022. No significant CCR unit closure-related construction work was completed in December 2022.							
January 2023	Completed updates to the Water Well Pollution Prevention Plan (WWPPP) to obtain INDR NPDES GP#6 coverage for temporary groundwater dewatering well construction. Temporary groundwater dewatering wells installed around the north half of the Upper Ash Pond.							
January 2023	Prepared an Antidegradation Alternatives Analysis for temporary groundwater dewatering discharges to surface water.							
February 2023 Published a public notice initiating the public review/comment period for the Antidegradati Analysis for temporary groundwater dewatering discharges to surface water. Permit coverage GP9 for these surface water discharges will be covered following the public review/comment development of a Dewatering Pollution Prevention Plan (DWPPP), and electronic Notice of In								

Date	Activity						
February 2023	Submitted responses to agency review questions on the state sanitary disposal project closure permit application.						
February 2023	Received approval of the state sanitary disposal project closure permit for the LAN Upper Ash Pond.						
February 2023	Submitted a request for and received a Temporary and Limited Degradation Approval for the use of a flocculant and acid during treatment and surface water discharges of water from the Upper Ash Pond during closure construction.						
February 2023	Temporary groundwater dewatering wells installed around the north half of the Upper Ash Pond. Excavation, hauling, and placement of CCR from the northeast limits of the Upper Ash Pond to the South Pond Closure Area. Construction of a dewatering treatment system laydown pad with imported soil fill at the northeast limits of the Upper Ash Pond.						
March to April 2023	Operated groundwater dewatering wells and treatment system to remove surface water from the north half of the Upper Ash Pond.						
April 2023	Removed elevated walkway and old outfall structure in the north half of the Upper Ash Pond.						
April 2023	Received Iowa DNR Flood Plain Development Permit.						
April to May 2023	Excavated CCR from the north half of the Upper Ash Pond and placed it in the South Pond Closure Area.						
May 2023	Received Sovereign Lands Construction Permit from IDNR and Flood Plain Development Permit from Allamakee County.						
May 2023 - August 2023	Placed and compacted imported general fill in the north half of the Upper Ash Pond.						
May 2023 - August 2023	Excavated coal and coal impacted soils from the coal yard and placed in the Ash Landfill and South Pond Closure Area.						
June 2023 - July 2023	Placed imported select clay cover layer on the Ash Landfill.						
July 2023 - August 2023	Placed imported low permeability soil layer in South Pond Closure Area.						
August 2023	Placed imported topsoil in coal yard and closure areas.						
July - August 2023	Abandoned groundwater dewatering wells.						
August 2023	Received Joint Permit Application Approval from USACE.						

Date	Activity						
	Activities Completed During the Current Semiannual Reporting Period						
August - September 2023	Upper Ash Pond closure geotechnical monitoring instrumentation (inclinometers and vibrating wire piezometers) were abandoned.						
September 2023	Substantial completion of Ash Disposal Landfill closure.						
September 2023	Substantial completion of the Upper Ash Pond South Pond Closure Area.						
October 2023	Completion of former coal yard outlet structure modifications.						
October 2023	Completion of Ash Disposal Landfill, Upper Ash Pond closure areas, and former coal yard restoration activities.						
October 2023	Federal certification of the Ash Disposal Landfill closure in accordance with the written closure plan and the requirements of 40 CFR 257.102.						
November 2023	Submittal of Ash Disposal Landfill closure documentation report to IDNR in accordance with the written closure plan and Permit #03-SPD-05-01P.						
December 2023	Received closure permit #05-SDP-05-01C for the Ash Disposal Landfill from IDNR.						
November 2023 - March 2024	Weekly CCR inspections of Upper Ash Pond and monthly closure inspections of the Ash Disposal Landfill.						

Created by: Last revision by: Checked by: NDK

BSS

ΤK

Date: <u>2/19/2020</u> Date: <u>2/8/2024</u> Date: <u>2/22/2027</u>

I:\25220082.00\Deliverables\2024 Semiannual - Selection of Remedy\2024 March Semiannual SOR Report\Tables\[Table 1B_Timeline for Closure

Table 2. CCR Rule Groundwater Samples SummaryLansing Generating Station / SCS Engineers Project #25220082.00

Sample Dates	Background Well		Downgradient Wells											
	MW-6	MW-301	MW-302	MW-302A	MW-303	MW-304	MW304A	MW-305	MW-306	MW-306A	MW-307	MW-307A	MW-308	MW-309
10/2/2019	Α	А	А	NI	А	A-NE	NI	A-NE	A-NE	NI	NI	NI	NI	NI
12/5/2019				NI			NI		Add.	NI	NI	NI	NI	NI
2/5/2020									Add.		NI	NI	NI	NI
5/20/2020	A	А	А	A-NE	A	A-NE	A-NE	A-NE	A-NE	A-NE	NI	NI	NI	NI
7/6/2020				A-NE			A-NE			A-NE	NI	NI	NI	NI
8/18/2020	Add.	Add.	Add.	Add.	Add.	Add.	Add.	Add.	Add.	Add.	NI	NI	N	NI
10/19-20/2020	A	А	А	A-NE	А	A-NE	A-NE	A-NE	A-NE	A-NE	NI	NI	N	NI
2/23/2021							Add.		Add.		NI	NI	N	NI
4/7-9/2021	A	А	А	A-NE	A	A-NE	A-NE	A-NE	A-NE	A-NE	NI	NI	NI	NI
7/12/2021					-		Add.		Add.		A-NE	A-NE		
8/13/2021					-						A-NE	A-NE		
10/25-27/2021	A	А	А	A-NE	A	A-NE	A-NE	A-NE	A-NE	A-NE	A-NE	A-NE		
4/4-6/2022	A	А	А	A-NE	А	A-NE	A-NE	A-NE	A-NE	A-NE	A-NE	A-NE	WL	WL
10/17-19/2022	A	A	A	A-NE	A	A-NE	A-NE	A-NE	A-NE	A-NE	A-NE	A-NE	WL	WL
4/10-11/2023	A	А	А	A-NE	DRY	A-NE	A-NE	A-NE	A-NE	A-NE	A-NE	A-NE	WL	WL
10/30-31/2023	A	А	A	A-NE	WL	A-NE	A-NE	A-NE	A-NE	A-NE	A-NE	A-NE	WL	WL
Total Samples	10	10	10	10	8	10	12	10	14	10	7	7	N/A	N/A

Abbreviations:

A = Samples analyzed for assessment monitoring parameters A-NE - Assessment monitoring for nature and extent, well sampled for select Appendix IV and selection-of-remedy parameters Add. = Additional sampling event for selected parameters -- = Not Sampled NI = Not Installed AB = Abandoned well N/A= not applicable WL = Water level measurement only

Notes:

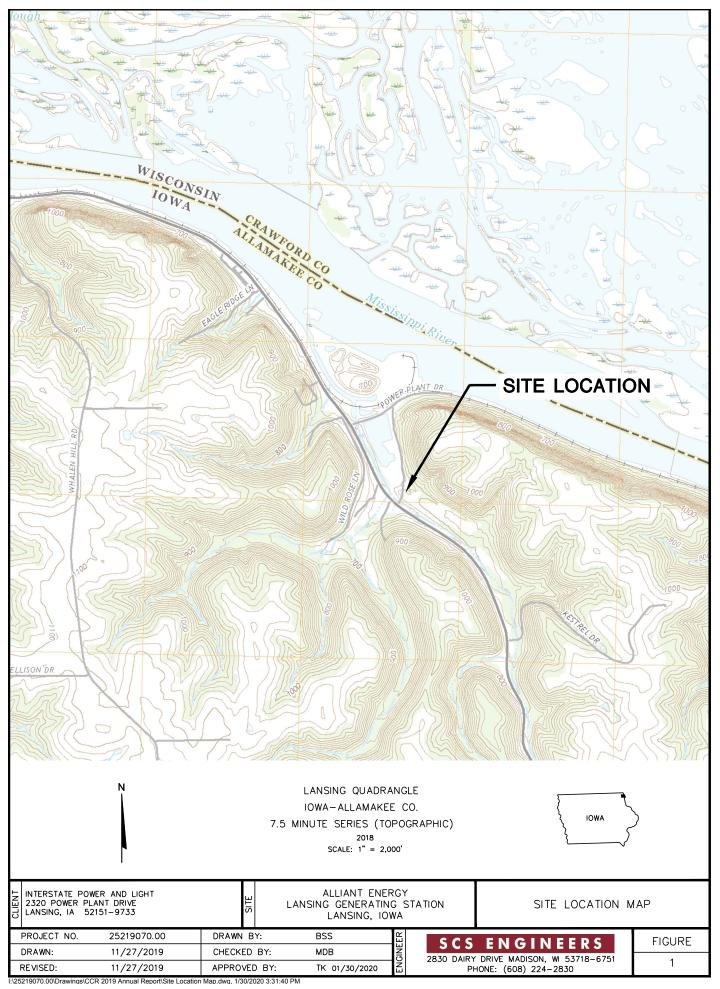
Monitoring wells MW-308 and MW-309 were installed for horizontal groundwater flow and sample collection is not currently planned for these two wells.

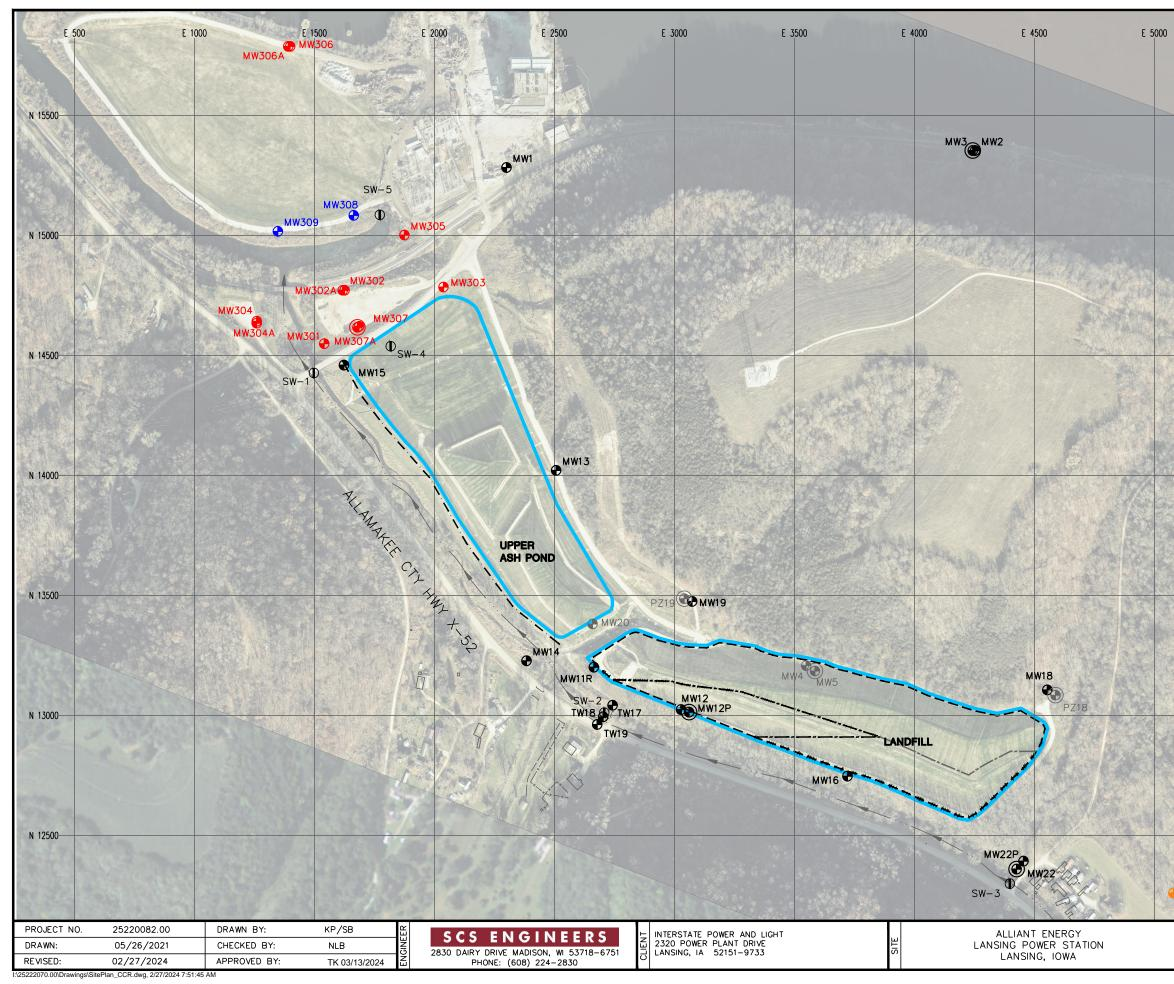
Created by:	NDK	Date: 2/19/2020
Last revision by:	NLB	Date: 3/5/2024
Checked by:	AJR	Date: 3/12/2024

I:\25220082.00\Deliverables\2024 Semiannual - Selection of Remedy\2024 March Semiannual SOR Report\Tables\[Table 2_GW_Samples_Summary_Table_LAN.xlsx]GW Summary

Figures

- 1 Site Location Map
- 2 Site Plan and Monitoring Well Locations



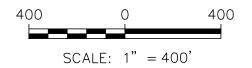


LEGEND

	APPROVED LIMITS OF WASTE
	LIMITS OF PHASE 1 FINAL COVER
	LIMITS OF PHASE 2 FINAL COVER
	CCR LIMITS
	SLURRY WALL
	EXISTING STREAM
⊕ sw−1	EXISTING STAFF GAUGE
	EXISTING MONITORING WELL
MW12P	EXISTING PIEZOMETER
• MW4	ABANDONED MONITORING WELL
MW5	ABANDONED PIEZOMETER
⊕ M₩301	CCR MONITORING WELL
⊕ M₩6	CCR BACKGROUND MONITORING WELL
	WATER LEVEL WELL (NOT PART OF CCR RULE MONITORING SYSTEM)



- 1. MONITORING WELL LOCATIONS AND CCR UNIT LIMITS ARE APPROXIMATE.
- 2. MONITORING WELL MW20 WAS ABANDONED ON MAY 5, 2022.
- 3. AERIAL IMAGERY OBTAINED FROM DRONEVIEW MAPPING, DATED NOVEMBER 25, 2023.



SITE PLAN AND MONITORING WELL LOCATIONS